

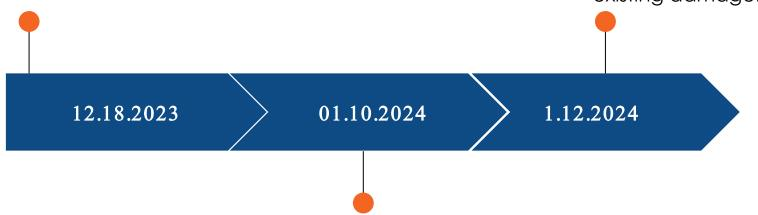
December 18 2023-January 12, 2024

- 3 Storms in 30 days -

First of three major winter storms

- Sinkhole on Atlantic Drive, road closed.
- Severe overwash Left Fork
- Donnelly House threatened
- WHOI mast base exposed

No major impact, storm contributed to existing damage.



Second major winter storm

- Herring Creek Culvert Collapsed
- Norton Point Flattened
- Mattakesett Creek filled in at entrance to Katama Bay






"The Shack"

Estimated repair cost: \$400,000




- 1929 Originally purchased by the Donnelly family
- 1938 Only fishing camp to survive the hurricane of '38
- WWII housed Navy Sailors looking out for enemy subs
- 1983 Taken by the Commonwealth
- 1991 Hurricane Bob Structure picked up and spun around, chimney destroyed
- 2024 demolished and removed by MA DCR













Structures Damaged December 2023





Atlantic Drive Damage December 2023





Access limited to homes on Atlantic Drive.

Atlantic Drive closed: Dec 2023 - April 2024

Norton Point Damage










January Storm Damage

Herring
Creek
culvert/
bridge at
Herring
Creek Rd &
Atlantic Drive
: DESTROYED





Edgartown Bay Road overlooking eastern edge of Katama Bay where Herring Creek connects to the Bay. Norton Point became a sandbar.





Demolition





Restoration









Norton Point

Left Fork



Town/ State/ Federal Departments Involved

Conservation

Dredge

Highway

Parks

Accounting

Town Administrator

Selectboard

Edgartown Fire Deptartment

Edgartown Police Department

DCR

FEMA

MEMA



NGOs and local businesses involved:

Woods Hole Group

Handy Trucking

John Keene Excavation

WHOI

MA DEP Boston