





The Big Picture


Threats to our coastal communities, the economy, and the ecology that we depend on:

Coastal Storms


Water Inundation


Flooding


Marine Debris



Partnerships Are Essential







HELP PUT BENTHIC MAPPING TO WORK IN WAQUOIT BAY

Please join the Waquoit Bay Benthic Mapping Workshop on Wednesday, July 17, 2024. Together, we will identify local management and research needs for local benthic mapping data, discuss strategies to meet those needs, and help shape a benthic mapping program at the Waquoit Bay National Estuarine Research Reserve that serves our region's management and scientific communities.

Project Partners & Contributors

































